

Planning Framework Overview

Saluda River Basin Council – Meeting #2, April 19th, 2023

Scott Harder Hydrology Section Chief SC Department of Natural Resources




Contents of Planning Framework



Sections:

- 1. Executive Summary
- 2. Introduction
- 3. River Basin Planning Process
- 4. Methodologies for Evaluating Water Availability
- 5. River Basin Plan Table of Contents
- 6. River Basin Planning Process Implementation
- 7. River Basin Plan Implementation
- 8. State Water Plan

Appendix: River Basin Council Bylaws



Planning Framework is available for review and download at: <u>https://hydrology.dnr.sc.gov/water-planning-framework.html</u> 15

Section 2. Introduction

B

Describes:

- Purpose and importance of state and river basin planning.
- Role of State Water Planning Process Advisory Committee (PPAC).
- Guiding principles.
- Regulatory framework.

Planning framework:

1. Executive Summary

2. Introduction

- 3. River Basin Planning Process
- 4. Methodologies for Evaluating Water Availability
- 5. River Basin Plan Table of Contents
- 6. River Basin Planning Process Implementation
- 7. River Basin Plan Implementation
- 8. State Water Plan

Appendix: River Basin Council Bylaws

Much of this information was presented at the first Council meeting.

Section 3. River Basin Planning Process

Describes:

- How the River Basin Plan will be developed.
- The roles and responsibilities of:
 - River Basin Councils
 - State and Federal Agencies
 - Contractors
 - PPAC
- Stakeholder/public participation.
- Coordination with other planning bodies and committees.

Planning framework:

- 1. Executive Summary
- 2. Introduction

3. River Basin Planning Process

- 4. Methodologies for Evaluating Water Availability
- 5. River Basin Plan Table of Contents
- 6. River Basin Planning Process Implementation
- 7. River Basin Plan Implementation
- 8. State Water Plan



Section 4. Methodologies for Evaluating Water Availability

- Describes:
 - Hydrologic models used to evaluate water availability.
 - Four scenarios for RBC evaluation.
 - Approach to evaluating water management strategies.
- Defines:
 - Surface and Groundwater Availability.
 - Surface and Groundwater Shortage, etc.

A future RBC meeting will cover this section in more detail.

Planning framework:

- 1. Executive Summary
- 2. Introduction
- 3. River Basin Planning Process
- 4. Methodologies for Evaluating Water Availability
- 5. River Basin Plan Table of Contents
- 6. River Basin Planning Process Implementation
- 7. River Basin Plan Implementation
- 8. State Water Plan



Section 4. Methodologies for Evaluating Water Availability

- Based, in part, on methodologies used in Texas for evaluating water availability.
- Provides consistency designates a common set of definitions and processes to use across the State.

Big Picture – this is a gap analysis; the RBC will be determining where and when demand exceeds supply under varying demand scenarios and deciding how to manage water to close the gaps.

Planning framework:

- 1. Executive Summary
- 2. Introduction
- 3. River Basin Planning Process

4. Methodologies for Evaluating Water Availability

- 5. River Basin Plan Table of Contents
- 6. River Basin Planning Process Implementation
- 7. River Basin Plan Implementation
- 8. State Water Plan



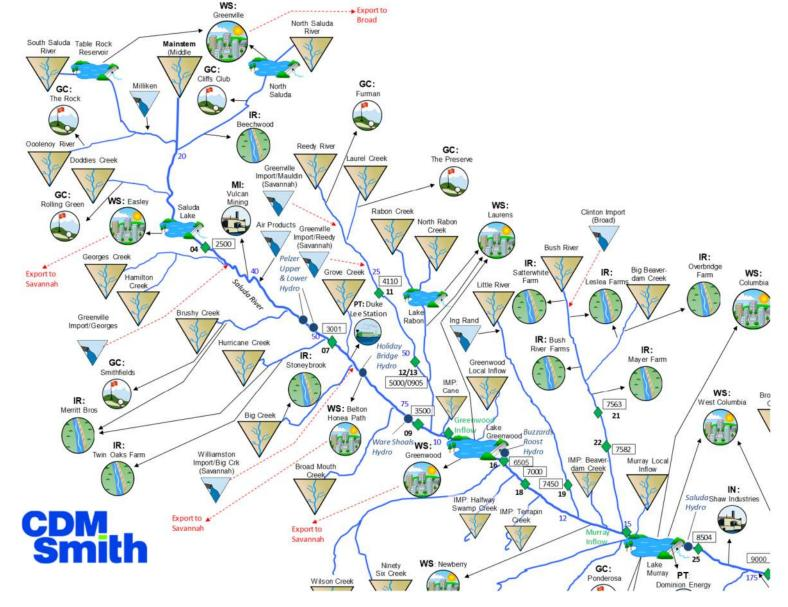
Surface Water Demand Scenarios



- Four scenarios to be reviewed by each River Basin Council:
 - 1. Current Surface Water Use
 - 2. Permitted and Registered Water Use Scenario
 - 3. Moderate Water-Demand Projection
 - 4. High Water-Demand Projection
- Scenarios focus on "water demand" side as opposed to "water supply" side.
- Additional water demand scenarios can be recommended by the RBC:
 - Based on different assumptions used in existing projections (more aggressive growth rates, for example).
 - New water-demand projection scenarios must be submitted to SCDNR in writing by the RBC for consideration.

Saluda Surface Water Model (SWAM)





Model is a decisionmaking tool used to assess water availability and management strategies, and will support the development of River Basin Plans

https://hydrology.dnr.sc.gov/surface-water-models.html

Technical Advisory Committees



- Planning Framework calls for permanent Groundwater and Surface Water Technical Advisory Committees (TACs).
- Purpose: to provide the State agencies and River Basin Councils with technical assistance and support during the development of River Basin Plans and the new State Water Plan.
 - Advise state agencies on any new data, model revisions or extensions, and alternative modeling platforms that could be used for planning purposes.
 - Approve the use of supplemental modeling platforms in the planning process.
 - Advise RBCs on model scenarios and assist in the interpretation of modeling results.
- Primarily serves as a "reactive" body as opposed to "proactive".
 - TACs respond to technical questions/issues that arise in the planning process as needed.



Section 5. River Basin Plan Table of Contents

- Provides a detailed description of the "*minimum requirements*" for each Chapter.
- RBCs should generally adhere to this organization structure.
- Some discretion to include additional information not explicitly stated in the Planning Framework.

Planning framework:

- 1. Executive Summary
- 2. Introduction
- 3. River Basin Planning Process
- 4. Methodologies for Evaluating Water Availability

5. River Basin Plan Table of Contents

- 6. River Basin Planning Process Implementation
- 7. River Basin Plan Implementation
- 8. State Water Plan





Section 5. River Basin Plan Table of Contents

- 1. Introduction
- 2. Description of the Basin
- 3. Water Resources of the Basin
- 4. Current and Projected Water Demand
- 5. Comparison of Water Resource Availability and Water Demand
- 6. Water Management Strategies
- 7. Water Management Strategy Recommendations
- 8. Drought Response
- 9. Policy, Legislative, Regulatory, Technical and Planning Process Recommendations
- 10. River Basin Plan Implementation

Section 6. River Basin Planning Process Implementation

- Four Phases of Plan Development:
 - Phase 1 orientation, administrative aspects, background information.
 - Phase 2 technical analyses used to assess water availability.
 - Phase 3 analysis of water management strategies.
 - Phase 4 preparation of draft and final River Basin Plans incorporating final water management strategies and other recommendations.
- RBC responsible for submitting progress reports after each major phase.



Planning framework:

- 1. Executive Summary
- 2. Introduction
- 3. River Basin Planning Process
- 4. Methodologies for Evaluating Water Availability
- 5. River Basin Plan Table of Contents

6. River Basin Planning Process Implementation

- 7. River Basin Plan Implementation
- 8. State Water Plan

Section 7. River Basin Plan Implementation

- River Basin Plans are not intended to be static documents.
- The River Basin Plan is required to have a 5-year Implementation Plan (Chapter 10 of the River Basin Plan):
 - Objectives based on recommended water management strategies and other recommendations.
 - Schedule.
 - Budget.
- RBCs are required to meet annually (between successive iterations of river basin planning) but frequency dependent on objectives and available funding.
- Implementation challenges/considerations:
 - Funding.
 - Broader stakeholder buy-in.
 - No regulatory authority.

Section 8. State Water Plan

- Contingent upon completion of 8 River Basin Plans.
- Major content includes:
 - A summary of legislative, policy, process, and program recommendations regarding the State's water resources documented in the River Basin Plans.
 - A summary of each River Basin Plan's water availability analyses and conclusions.
 - An evaluation of statewide trends in water use and availability.

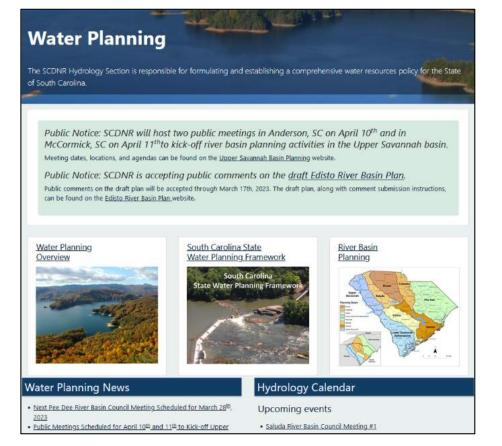
B

Planning framework:

- 1. Executive Summary
- 2. Introduction
- 3. River Basin Planning Process
- 4. Methodologies for Evaluating Water Availability
- 5. River Basin Plan Table of Contents
- 6. River Basin Planning Process Implementation
- 7. River Basin Plan Implementation

8. State Water Plan

SCDNR Hydrology Website

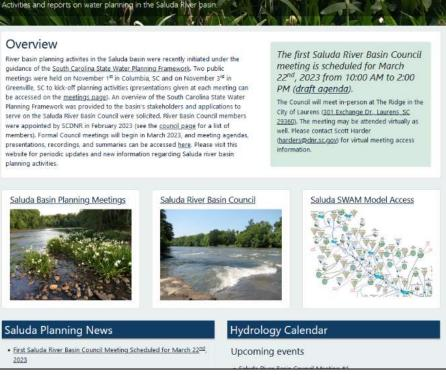


https://hydrology.dnr.sc.gov/water-planning.html

Site will host:

- Announcements/Calendar of Events
- Access to water planning documents Planning Framework, technical reports
- RBC meeting materials agendas, presentations, recordings





Saluda Basin Planning

